DEFENSE THREAT REDUCTION AGENCY



Making the World Safer

CHEMICAL/BIOLOGICAL SOURCE CHARACTERIZATION

Richard Fry – DTRA R. Ian Sykes – L-3 Titan Ronald Kolbe - NGIT S&T CBIS, October 25-28, 2005

OUTLINE

- Background
- Problem
- Previous Work
- Proposed Solutions





Making the World Safer

BACKGROUND

- Atmospheric Transport and Dispersion (ATD) Models
- Puff or Plume Models
- Estimate Location and Population Affected
- Key Elements
 - Size and Location of Release
 - Meteorological Data



PROBLEM



- Accidental or Terrorist Release
 - Source is Unknown (Size and Location)
- Therefore Hazard Prediction is Poor
- Identification of Source is Critical



UNCLASSIFIED

PREVIOUS WORK

- Fundamental Question for Environmental Science
 Pollution Source Attribution
- Accidental Release

- Chemical or Nuclear Plant or Transportation Accident

- Solution
 - Large Sensor Grid
 - Use ATD and Limited Sensor Data



PROPOSED SOLUTIONS

• FORWARD

- Guess Source
- Use ATD to Estimate the Hazard
- Does it Match?
- Iterate Guess and Recalculate
- Lots of Runs Required

BACKWARD

- Reverse Time
- Use Sensor Data and Run ATD Backward
- NOT THAT SIMPLE

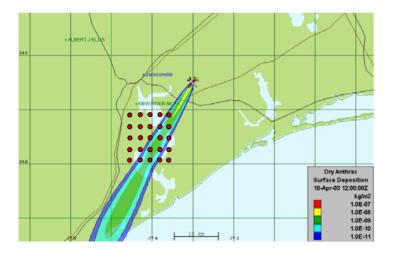


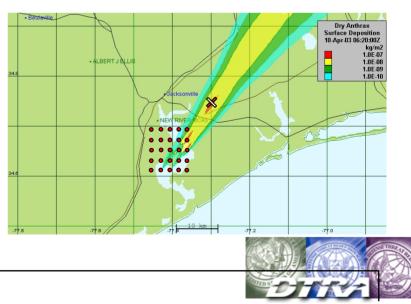


Making the World Safer

BACKWARD METHODS

- Adjoint Transport
- Reverse Diffusion





Making the World Safer

ADJOINT TRANSPORT

- Concept of Reverse Diffusion is based on the Adjoint Model
- Adjoint provides "inverse" relation between model input (release parameters) and output (sensor measurement)
- Inverse applies for a general class of sensors



UNCLASSIFIED

ADJOINT TRANSPORT OPERATOR

• For the advection-diffusion equation

$$L(c) = \frac{\partial c}{\partial t} + \frac{\partial}{\partial x_i} (u_i c) - \kappa \nabla^2 c$$

we have

$$L^*(c^*) = -\frac{\partial c^*}{\partial t} - u_i \frac{\partial c^*}{\partial x_i} - \kappa \nabla^2 c^*$$

which can be interpreted as reverse time, reverse velocity, but positive diffusion



Making the World Safer

GENERAL SENSOR

- KEY TO THE METHOD Mapping Sensor Response Back to a Source
- Assume sensor output can be expressed as a linear function (weighted integral) of the concentration field

$$S = \int c(\mathbf{x},t) R^*(\mathbf{x},t) d^3 \mathbf{x} dt = \langle c, R^* \rangle$$

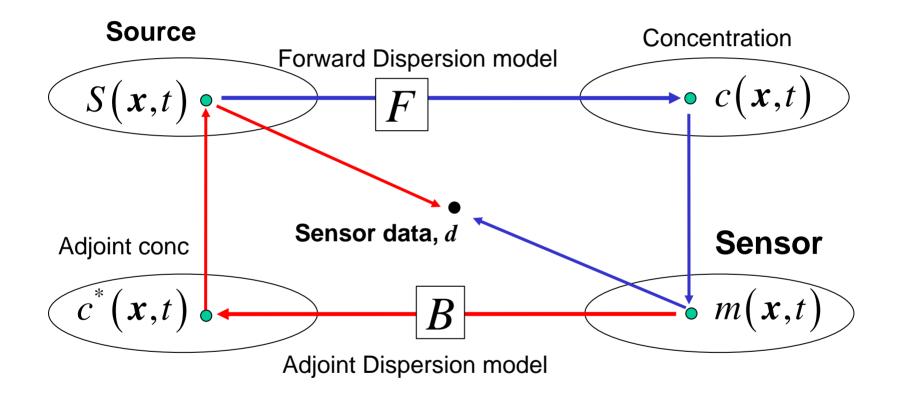
where R^* is the sensor response function

- example is point sensor at $\mathbf{x}_0, t_0 : \mathbf{R}^* = \delta(\mathbf{x} \mathbf{x}_0, t t_0)$
- Solve Adjoint System: $L^*(c^*) = R^*(\mathbf{x}, t)$
- Adjoint Concentration gives Relationship between Source and Sensor Output



UNCLASSIFIED

ILLUSTRATED SCHEMATICALLY





UNCLASSIFIED

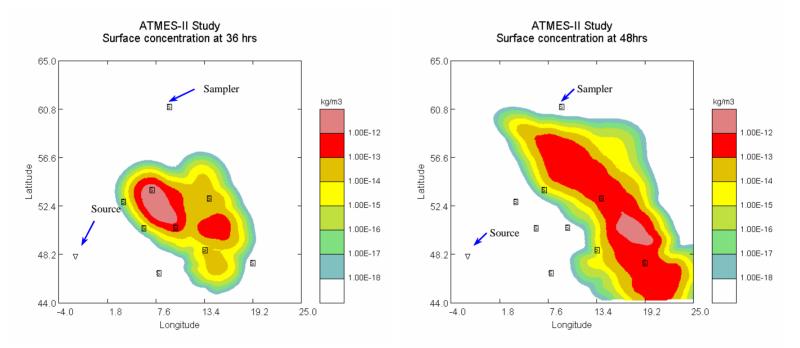
MULTIPLE SENSORS

- Any sensor data, *S*, defines a complete field (upwind space and previous time) of release mass, *Q*, "possibilities"
- Use multiple sensors to determine locations of consistency, i.e., same release mass for all sensors
- Note this requires a separate reverse calculation for each sensor measurement
- Release location function
 - need a measure of the range of estimates
 - wider range implies less likely as a release estimate



IDEALIZED CASE

• Use HPAC to generate sensor data for a 4100kg release over 1 hour using ETEX meteorology

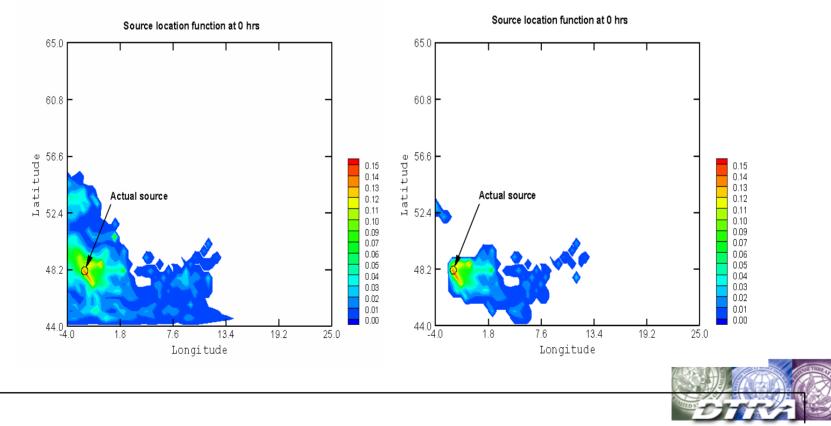




UNCLASSIFIED

RELEASE ESTIMATE

Release Location Function without/with Null data
– release mass estimate is 2400kg



UNCLASSIFIED

TANGENT LINEAR ADJOINT

- Utilizes Automated Differentiation
- Uses Cost Function, J
- Jacobian of Transport Function

$$\frac{\partial J(\boldsymbol{y}(\boldsymbol{x}))}{\partial x_i} = \sum_k \frac{\partial F_k}{\partial x_i} \frac{\partial J}{\partial y_k}$$

or $\nabla_x J(\boldsymbol{y}) = K^T \nabla_y J(\boldsymbol{y})$

- Refines Initial Source Estimate
- Refines Hazard Prediction



FUTURE WORK

- Generalize sensor and release types
- Investigate probabilistic aspects
 - can we reverse the fluctuation variance equation?
- Investigate Bayesian or other techniques for combining sensor and other data
 - improved definition of source location/strength probabilities
 - multiple source possibility



SUMMARY

- Will Provide Statistical Estimate of Source
 - Location and Strength
 - Improved Estimate of Effective Area and Population
- Proven Science that will provide an Answer

