INTERAGENCY INNOVATION AT WORK KATRINA TO IKE

Contributing Factors

- Office of Performance Management
 - Innovation Council
 - Organizational Performance Consultants
- Air Force Combat Support Office
 - •COL Paul Hastert USAF
- PFPS Technical Interchange Meetings
- Industry Partners

AIS Tracking

- Built using .Net based tracking overlay developed for Army PEO STRI
- Receives information From AIS radio
- Allows users to enter manual sighting report
- Results saved as CoT



Address Lookup

- Uses Database from NGAs HSIP Gold 2007 CD
- Database read by ESRI Component (C/JMTK)
- Standalone
 Application can be used with any version of FalconView

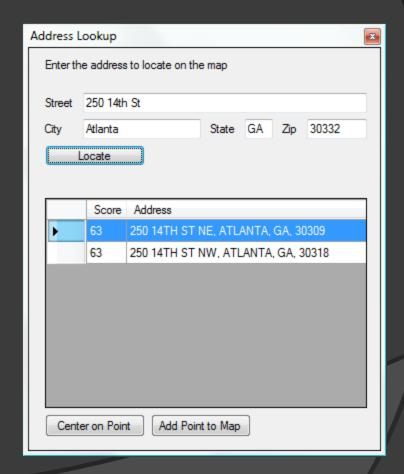
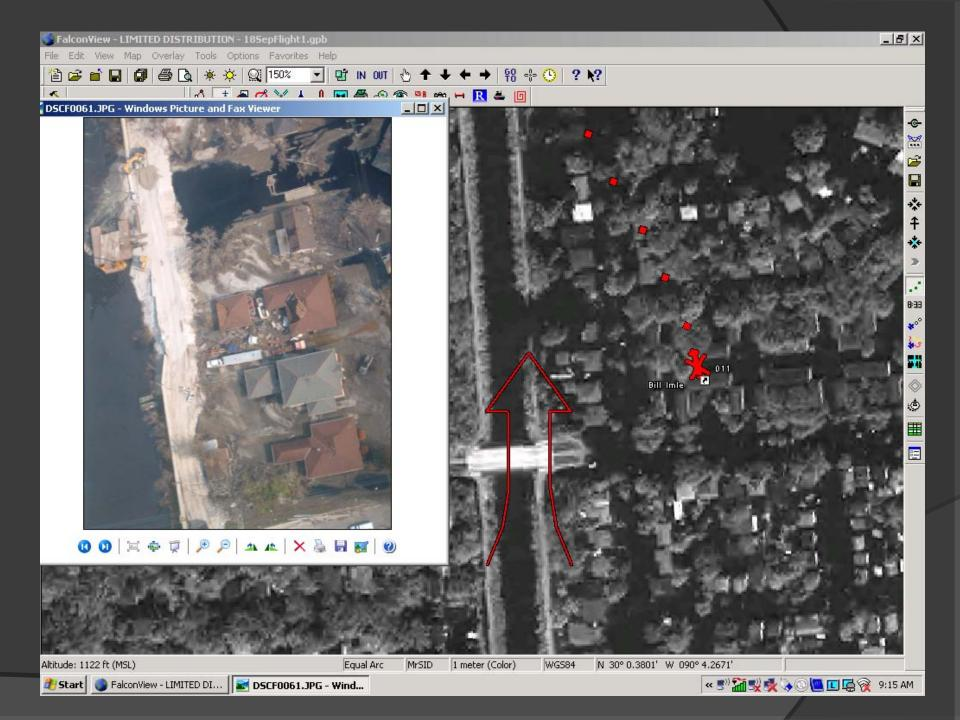


Photo GeoTagging

- Allows user to "geo-tag" photos based on GPS location or by pointing and clicking
- User can create point overlay or drawing overlay based on geo-tagged photos
- Compatible with geotagged photos from Red Hen or Picassa

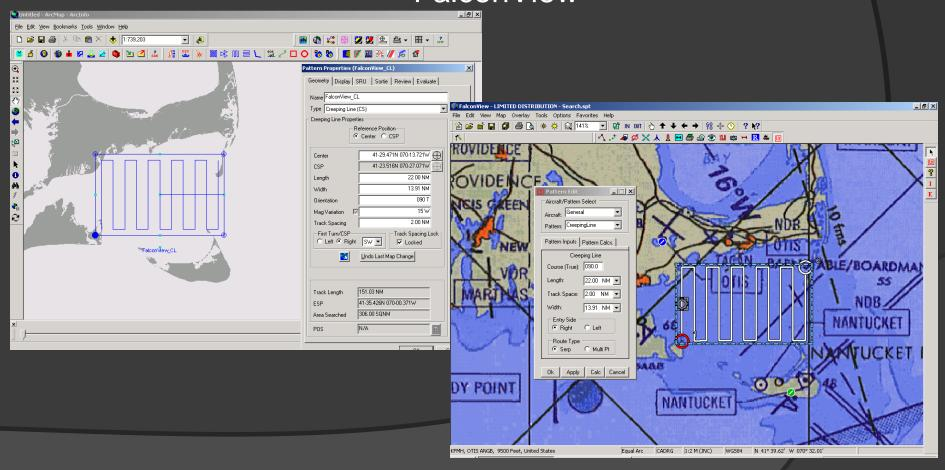




Search Planning

SAROPS to FalconView

Creeping Line within Nantucket Sound Exported to FalconView



The Collaboration Continues...

• AWACS Cursor On Target Feed

- Weather
 - XM Satellite Weather Feed
 - SOCOM Weather Server

ROVER video