

Holographic Radar – a universal solution

Collision avoidance, wind farms and scoring!



NDIA targets and ranges conference

Gary Kemp

26 October 2010 S4923-P-064 v0.7



- 1 Short introduction to Cambridge Consultants
- What is holographic radar?
- 3 Applications of holographic radar



- **1** Short introduction to Cambridge Consultants
- What is holographic radar?
- 3 Applications of holographic radar



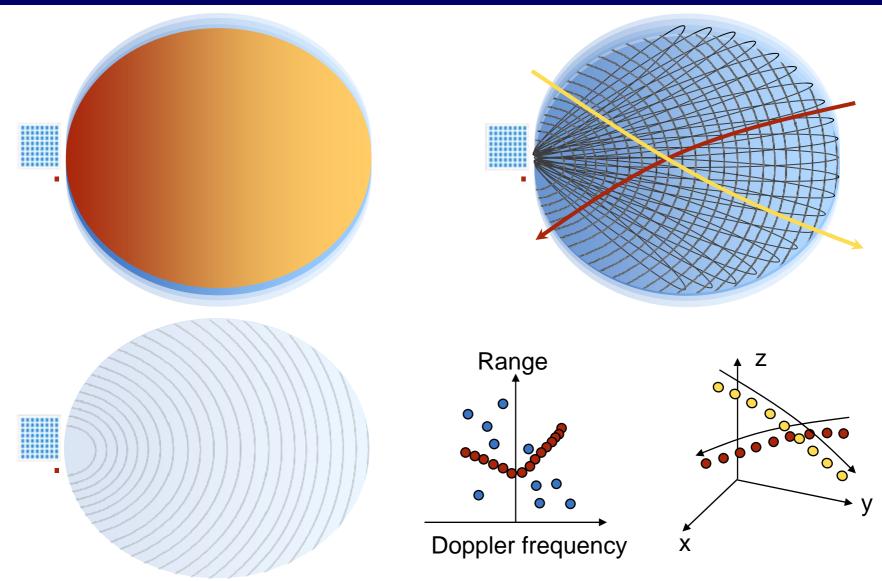
What is Holographic radar?

Holographic radar implements Skolnik's vision of Ubiquitous Radar

- Holographic Radar looks continuously at a whole volume of space (rather than scanning).
- It acquires fully sampled amplitude and phase information from every object within the volume.
- It provides range, azimuth, elevation and Doppler information for every detected object.
- Tracking algorithms discriminate moving targets and clutter.
- Clutter is removed without loss of sensitivity.
- Practical holographic radar is possible in the modern day due to the availability of high-power processor devices at reasonable cost.



Holographic radar






- **1** Short introduction to Cambridge Consultants
- What is holographic radar?
- 3 Applications of holographic radar



Collision warning radar



5-channel array for automotive pre-crash sensing – a minimum holographic array



Collision warning radar



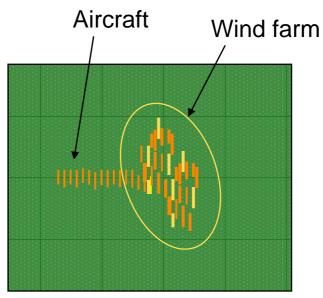
8



Wind farms and Primary Surveillance Radar

Many wind farm planning applications are stalled





Absence of vertical discrimination combined with scan aliasing makes it impossible for a PSR to separate the track from the clutter.

Holographic radar provides the solution.




Wind farm infill radar

CH-InFill is a holographic radar located at or near a wind farm to generate local, high-resolution, 3D infill data

- The sensor is located in or near the wind farm
- It sees through and around the turbines without disruption
- Nothing else has been shown to do this



- Range up to 13km / 43,000ft
- Reporting rate 3-10Hz





Wind farm infill radar - testing

66m diameter wind turbine



Remote-controlled helicopter with 2.2m² radar reflector




11



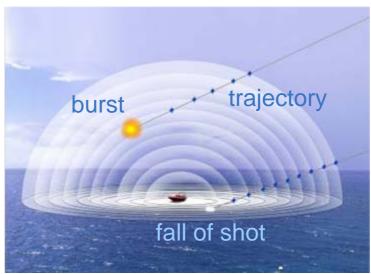
LSTS

Land and Surface Target Scorer (LSTS) system – in development

- The Land and Surface Target Scorer is a real-time vector scoring system for highly mobile targets operating in very cluttered environments.
- LSTS application of the CH radar is funded by the OSD Target Management Initiative program, sponsored and managed by NAWC-WD, Point Mugu, Target Systems Division, 5.3.1








1000ft scoring volume

LSTS

Two views of how LSTS will perform:



Migration process rejects clutter

Accuracy and throughput

Range (5" Shell)	50ft - 1000ft
Firing rate	Up to 20 rounds / minute
Along-track position accuracy	13ft / 5% at longer range
Target speed	Up to 46kts (at SS3)
	Up to 100mph (land)
Sea state	Up to sea state 3
Trajectory reporting	Within 3 seconds of projectile arrival



LSTS

LSTS program

Proof of Concept Phase (system design and single face build)

Start date: Jan 2010

System Requirements Review: April 2010

Preliminary Design Review: June 2010

Critical Design Review: September 2010

Test Readiness review: November 2010

Proof of Concept System trials with 5" shell: December 2010

Beta-prototype phase (complete system build and test)

Start date: Jan 2011

Trials with 50 cal rounds:
March 2011

Sea trials on HSMST: September 2011



Conclusions

Holographic radar is the best you can do in very cluttered environments

- Target and clutter separation
 - Continuously gather signals from a large volume of space
 - Fully sampled amplitude and phase data from every target
 - Separate targets of interest from clutter through tracking processes
- Applications in collision avoidance, PSR infill, scoring, through-wall, asset protection, border monitoring, other...
- LSTS system under development
 - 5" and 50 cal projectiles
 - Land and sea surface targets
 - Proof of Concept sea trials in December 2010



- **1** Short introduction to Cambridge Consultants
- What is holographic radar?
- 3 Applications of holographic radar



Contact details:

Cambridge Consultants Ltd Science Park, Milton Road Cambridge, CB4 0DW England

Tel: +44(0)1223 420024 Fax: +44(0)1223 423373

Registered No. 1036298 England

info@CambridgeConsultants.com www.CambridgeConsultants.com Cambridge Consultants Inc

101 Main Street Cambridge MA 02142 USA

Tel: +1 617 532 4700 Fax: +1 617 737 9889

17





^{© 2010} Cambridge Consultants Ltd, Cambridge Consultants Inc. All rights reserved.